# 'Ein 'Arik Village Profile



Prepared by



 $The \ Applied \ Research \ Institute-Jerusalem$ 

**Funded by** 



**Spanish Cooperation** 

2012

# Acknowledgments

ARIJ hereby expresses its deep gratitude to the Spanish Agency for International Cooperation for Development (AECID) for their funding of this project.

ARIJ is grateful to the Palestinian officials in the ministries, municipalities, joint services councils, village committees and councils, and the Palestinian Central Bureau of Statistics (PCBS) for their assistance and cooperation with the project team members during the data collection process.

ARIJ also thanks all the staff who worked throughout the past couple of years towards the accomplishment of this work.

# **Background**

This report is part of a series of booklets, which contain compiled information about each city, town, and village in the Ramallah Governorate. These booklets came as a result of a comprehensive study of all localities in Ramallah Governorate, which aims at depicting the overall living conditions in the governorate and presenting developmental plans to assist in developing the livelihood of the population in the area. It was accomplished through the "Village Profiles and Needs Assessment;" the project funded by the Spanish Agency for International Cooperation for Development (AECID).

The "Village Profiles and Needs Assessment" was designed to study, investigate, analyze and document the socio-economic conditions and the needed programs and activities to mitigate the impact of the current unsecure political, economic and social conditions in Ramallah Governorate.

The project's objectives are to survey, analyze, and document the available natural, human, socioeconomic and environmental resources, and the existing limitations and needs assessment for the development of the rural and marginalized areas in Ramallah Governorate. In addition, the project aims at preparing strategic developmental programs and activities to mitigate the impact of the current political, social, and economic instability with the focus on the agricultural sector.

All locality profiles in Arabic and English are available online at http://vprofile.arij.org.

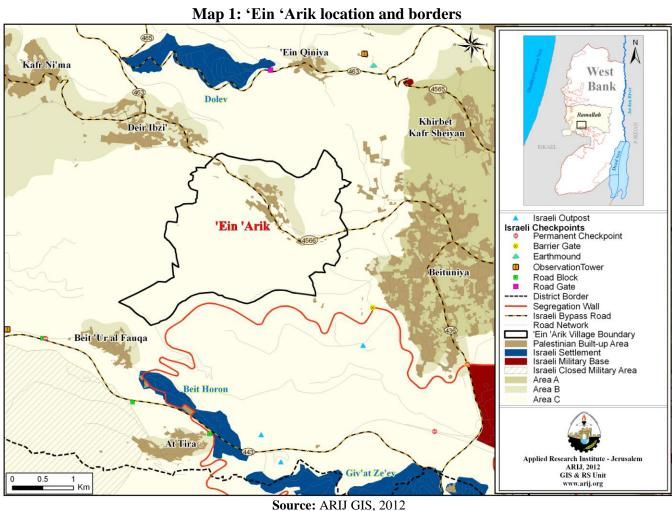
# **Table of Contents**

Location and Physical Characteristics	4
History	5
Religious and Archaeological Sites	6
Population	6
Education	7
Health Status	8
Economic Activities	8
Agricultural Sector	9
Institutions and Services	12
Infrastructure and Natural Resources	12
Environmental Conditions	14
Impact of the Israeli Occupation	15
Development Plans and Projects	17
Implemented Projects	17
Proposed Projects	17
Locality Development Priorities and Needs	18
References:	19

# 'Ein 'Arik Village Profile

# **Location and Physical Characteristics**

'Ein 'Arik is a Palestinian village in the Ramallah Governorate located 5.6km north-east of Ramallah City. 'Ein 'Arik is bordered by Beituniya and 'Ein Qiniya villages lands to the east, Beituniya town to the south, Deir 'Ibzi' village lands to the west and Deir 'Ibzi' village to the north (ARIJ GIS, 2012) (See Map 1).



'Ein 'Arik is located at an altitude of 554m above sea level with a mean annual rainfall of 589mm. The average annual temperature is 16 °C and the average annual humidity is approximately 61% (ARIJ GIS, 2012).

Since 1998, 'Ein 'Arik has been governed by a village council which is currently administrated by 8 members appointed by the Palestinian National Authority. The village council is included within the Joint Services Council for 'Ein 'Arik, Deir 'Ibzi', Kafr Ni'ma and Bil'in. It has a permanent (rented) headquarters and owns a vehicle for the collection of solid waste ('Ein 'Arik Village Council, 2011).


It is the responsibility of the village council to provide a number of services to the residents of 'Ein 'Arik, including ('Ein 'Arik Village Council, 2011):

- 1. Infrastructure services, such as water and electricity provision and management.
- 2. Solid waste collection, road construction and restoration, street cleaning, and social development services.
- 3. Management and supervision of the village kindergarten.

## **History**

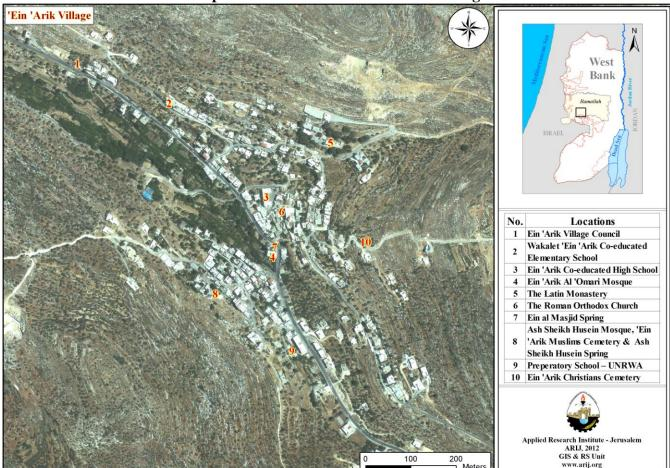
'Ein 'Arik was named due to the many springs located in the area ('Ein 'Arik Village Council, 2011).

The village was established over 50 years ago ('Ein 'Arik Village Council, 2011) (See photo below for 'Ein 'Arik village).



# Religious and Archaeological Sites

There is one mosque in the village, 'Ein 'Arik al Omari Mosque, and two churches, the Roman (Guadeloupe) Church and Al Bishara Latin Church. There are a few sires of archaeological interest, including Ash Sheikh Hasan Mosque, the Latin Church, the Roman Church, and some khirab (ruins), including Khirbet Kafr Shayyan, Khirbet Dubeen and Khirbet al Hafi ('Ein 'Arik Village Council, 2011) (See Map 2).



Map 2: Main locations in 'Ein 'Arik Village

Source: ARIJ GIS, 2012

# **Population**

According to the Palestinian Central Bureau of Statistics (PCBS), the total population of 'Ein 'Arik in 2007 was 1,473, of whom 726 were male and 747 female. There were 287 households living in 307 housing units.

#### Age Groups and Gender

The General Census of Population and Housing carried out by PCBS in 2007 showed the distribution of age groups in 'Ein 'Arik was as follows: 38.8% were less than 15 years of age, 55.7% were between 15 and 64 years of age, and 5.6% were 65 years of age or older. Data additionally showed that the sex ratio of males to females in the village is 97.2:100, meaning that males and females constitute 49.3% and 50.7% of the population respectively.

#### **Families**

'Ein 'Arik residents are from several families, mainly the Shillu, Shaheen, Bassah, Zeitah and Nimer families ('Ein 'Arik Village Council, 2011).

#### **Immigration**

The field survey conducted by the ARIJ team showed that approximately 10 people have left the village since the Al Aqsa Intifada in 2000 ('Ein 'Arik Village Council, 2011).

### **Education**

According to the results of the PCBS Population, Housing and Establishment Census-2007, the illiteracy rate among 'Ein 'Arik population was approximately 6.6%, of whom 70% were females. Of the literate population, 11.6% could only read and write with no formal education, 27.6% had elementary education, 33.1% had preparatory education, 11.5% had secondary education, and 9.6% completed higher education. Table 1 shows the educational level in the village of 'Ein 'Arik by sex and educational attainment in 2007.

Table 1: 'Ein 'Arik population (10 years of age and above) by sex and educational attainment

S E x	Illiterate	Can read & write	Elementary	Preparatory	Secondary	Associate Diploma	Bachelor	Higher Diploma	Maste r	PhD	Unknown	Total
M	21	62	150	195	59	22	22	-	4	-	-	535
F	49	62	144	158	64	28	25	-	1	-	-	531
T	70	124	294	353	123	50	47	-	5	-	-	1,066

Source: PCBS, 2009.

The village has one public school run by the Palestinian Ministry of Education and Higher Education (MoEHE), one private school, and two UNRWA schools (Directorate of Education in Ramallah, 2011) (See Table 2).

Table 2: Schools in 'Ein 'Arik by name, stage, sex, and supervising authority

	<u> </u>	
School Name	<b>Supervising Authority</b>	Sex
'Ein 'Arik Co-educated Secondary School	Government	Mixed
The Latin Patriarch / Ein 'Arik School	Private	Mixed
'Ein 'Arik Co-educated First Elementary School	UNRWA	Mixed
'Ein 'Arik Co-educated Second Elementary School	UNRWA	Mixed
<b>Source:</b> Directorate of Education in Ramallah, 2011		

In 2011 there were 456 students, 36 teachers, and 22 classes registered in the village (Directorate of Education in Ramallah, 2011). The average number of students per teacher in the school was 13, whilst the average number of students per class is approximately 21.

Furthermore, there are two kindergartens in 'Ein 'Arik. In total, these kindergartens host 81 children (Directorate of Education in Ramallah, 2011).

Table 3: Kindergartens in 'Ein 'Arik by name and supervising authority

Kindergarten	<b>Supervising Authority</b>	Number of Children
Children of Al Aqsa Kindergarten	Private	50
The Latin Patriarch/ 'Ein 'Arik Kindergarten	Civil Christian	31
<b>Source</b> : Directorate of Education in Ramallah, 2011		

### **Health Status**

There are a few health centers and services available in 'Ein 'Arik village, including Ein 'Arik private health center which includes a physician's clinic, a dental clinic and a pharmacy, and a physician's clinic run by the UNRWA. In the absence of any required health service or in emergencies, residents of 'Ein 'Arik use healthcare facilities in Beituniya town or visit Ramallah Governmental Hospital in Ramallah city ('Ein 'Arik Village Council, 2011).

The health sector in the village faces some obstacles and problems, including ('Ein 'Arik Village Council, 2011):

- 1. The village's main clinic does not operate on a daily basis.
- 2. The lack of specialized physicians.
- 3. The lack of an ambulance.

### **Economic Activities**

The economy in 'Ein 'Arik is entirely dependent on the industry sector, which absorbs 100% of the village workforce ('Ein 'Arik Village Council, 2011).

'Ein 'Arik village has 3 groceries, 3 vegetable and fruit shops, 2 butcheries, and 6 different professional workshops (carpentry, blacksmith etc.). The unemployment rate in 'Ein 'Arik reached around 20% in 2011 ('Ein 'Arik Village Council, 2011).

#### **Labor Force**

According to the PCBS Population, Housing and Establishment Census-2007, 35.2% of the 'Ein 'Arik labor force was economically active, of whom 82.4% were employed, and 64.4% were not economically active, of whom 48.6% were students and 34.8% were housekeepers (See Table 4).

Table 4: 'Ein 'Arik population (10 years of age and above) by sex and employment status-2007

S		Economical			Not Economically Active							
E X	Employed	Currently Unemployed	Unemployed (Never worked)	Total	Students	House- keeping	Unable to work	Not working & Not looking for work	Other Total		Un- known	Total
M	250	46	12	308	169	3	47	2	5	226	1	535
F	59	5	3	67	165	236	59	-	1	461	3	531
Т	309	51	15	375	334	239	106	2	6	687	4	1.066

Source: PCBS, 2009.

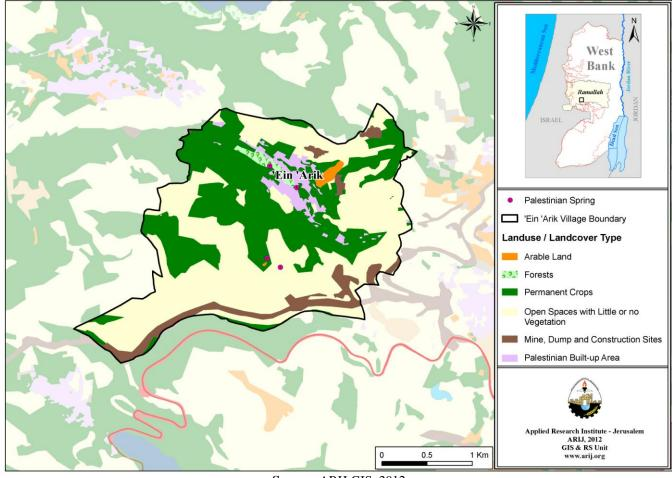
## **Agricultural Sector**

'Ein 'Arik lies on an area of 5,948 dunums, of which 2,188 dunums are arable land and 215 dunums are dedicated to residential services (see Table 5 and Map 3).

Table 5: Land use and land cover in 'Ein 'Arik village in 2010 (area in dunum)

Total	Built	A	gricultura (2,188)			Inland		Open	Area of Industrial,	Area of Settlement,
Area	up Area	Permanent Crops	Green- houses	Range -lands	Arable lands	water	Forests	Spaces	Commercial & Transport Unit	Military Bases & Wall Zone
5,948	215	2,146	0	0	42	0	69	3,075	401	0

**Source:** ARIJ – GIS Unit, 2012.



Map 3: Land use/land cover and Segregation Wall in 'Ein 'Arik Village

Source: ARIJ GIS, 2012

Table 6 shows the different types of rain-fed and irrigated open-cultivated vegetables in 'Ein 'Arik. The most common crop cultivated within this area is squash.

Table 6: Total area of rain-fed and irrigated open cultivated vegetables in 'Ein 'Arik village (dunum)

Fruity vegetables		Leafy	vegetable	Green	legumes	Bulbs		Other	vegetables	Total area	
RF	Irr.	RF	Irr.	RF	Irr.	RF	Irr.	RF	Irr.	RF	Irr.
18	11	0	1	11	1	5	0	5	0	39	13

Rf: Rain-fed, Irr: Irrigated

Source: Palestinian Ministry of Agriculture, 2009

Table 7 shows the different types of fruit trees planted in the area. 'Ein 'Arik is famous for olive crops; there are 1,435 dunums of land planted with olive trees in the village.

Table 7: Total area of fruit and olive trees in 'Ein 'Arik village (dunum)

Olives		Citrus		Stone-fruits		Pome fruits		Nuts		Other fruits		Total area	
Rf	Irr.	Rf	Irr.	Rf	Irr.	Rf	Irr.	Rf	Irr.	Rf	Irr.	Rf	Irr.
1,435	0	5	0	11	0	0	0	42	0	102	0	1,595	0

Rf: Rain-fed, Irr: Irrigated

Source: Palestinian Ministry of Agriculture, 2009

In terms of field crops and forage in 'Ein 'Arik, cereals (particularly wheat) are the most cultivated, covering an area of about 40 dunums (See Table 8).

Table 8: Total area of field crops in 'Ein 'Arik village (dunum)

Cereals		Bulbs		Bulbs Dry		Oil		Fora	ige	Stimulating		Other		Total									
				legun	ies	crop	OS	crops		crops		crops		crops		rops crops		os crops		crops		area	
Rf	Irr	Rf	Irr	Rf	Irr	Rf	Irr	Rf	Irr	Rf	Irr	Rf	Irr	Rf	Irr								
40	0	12	0	15	0	0	0	10	0	0	0	0	0	77	0								

Rf: Rain-fed, Irr: Irrigated

Source: Palestinian Ministry of Agriculture, 2009

The difference between the two sets of results obtained from the Ministry of Agriculture and by ARIJ's GIS Unit in sizes of agricultural areas is explained by the fact that the Ministry of Agriculture and the Palestinian Central Bureau of Statistics (2010) conducted a survey which used a definition of agricultural areas based on land ownership. Therefore, the areas included in the survey were those of actual holdings of agricultural areas instead of seasonal ones. The survey did not consider fragmented and small seasonal cultivated areas in residential and agricultural areas. ARIJ's survey, however, indicated the existence of a high proportion of small and fragmented holdings (home gardens) throughout the occupied Palestinian territories, thus accounting for the larger area of agricultural holdings calculated by ARIJ.

The field survey shows that 3% of the residents in 'Ein 'Arik rear and keep domestic animals such as sheep and goats (See Table 9).

Table 9: Livestock in 'Ein 'Arik village

Cows*	Sheep	Goats	Camels	Horses	Donkeys	Mules	Broilers	Layers	Bee Hives
0	246	636	0	0	0	0	0	0	0

\*Including cows, bull calves, heifer calves and bulls **Source:** Palestinian Ministry of Agriculture, 2009

There are approximately 15 kilometers of agricultural roads in the village, divided as follows ('Ein 'Arik Village Council, 2011):

Table 10: Agricultural Roads in 'Ein 'Arik Village and their Lengths

Suitability of Agricultural Roads	Length (km)
For vehicles	2
For tractors and agricultural machinery only	3
For animals only	7
Unsuitable	3

Source: 'Ein 'Arik Village Council, 2011

The agricultural sector in the village faces some problems, mainly ('Ein 'Arik Village Council, 2011):

- The economic infeasibility.
- The lack of capital.

### **Institutions and Services**

'Ein 'Arik village has a village council and a post office division ('Ein 'Arik Village Council, 2011).

### **Infrastructure and Natural Resources**

#### **Electricity and Telecommunication Services:**

'Ein 'Arik has been connected to a public electricity network since 1986. It is served by Jerusalem Electricity Company, which is the main source of electricity in the village and approximately 98% of the housing units in the village are connected to the network. However, the village residents face some problems concerning electricity, primarily the weak electrical power supply ('Ein 'Arik Village Council, 2011):

'Ein 'Arik is connected to a telecommunication network and approximately 90% of the housing units within the village boundaries are connected to phone lines ('Ein 'Arik Village Council, 2011).

#### **Transportation Services:**

There are 4 public buses and 1 taxi providing transportation to residents of 'Ein 'Arik village. Residents seeking to travel are often delayed by the Segregation Wall ('Ein 'Arik Village Council, 2011). The village has 5km of main roads which are paved and in good condition and 3km of secondary roads, also paved and in good condition ('Ein 'Arik Village Council, 2011).

#### **Water Resources:**

'Ein 'Arik is provided with water by the Jerusalem Water Department through the public water network established in 2000. Approximately 98% of housing units in the village are connected to the water network ('Ein 'Arik Village Council, 2011).

The quantity of water supplied to 'Ein 'Arik in 2010 was approximately 41,064 cubic meters. The estimated rate of water supply per capita is therefore about 76 liters/day. However, no 'Ein 'Arik citizen consumes this amount of water due to water losses, which are estimated to be approximately 26.5%. These losses happen at the main source, major transport lines, in the distribution network, and at the household level; therefore, the actual rate of water consumption per capita in 'Ein 'Arik is 56 liters per day (Jerusalem Water Authority, 2011). This is a low rate compared with the minimum quantity of 100 liters/capita/day proposed by the World Health Organization.

To determine water costs, the water authority has adopted an upward rate where the price of water increases with increasing consumption. Table 11 shows the price of water by category of consumption.

Table 11: Water tariffs of Jerusalem	Water Author	ity adopte	d since 01.01.2012

Consumption Category (m³)	Domestic (NIS/m³)	Industrial (NIS/m³)	Tourist (NIS/m³)	Commercial (NIS/m³)	Public Institutions (NIS/m³)
0 - 5	4.5	5.6	5.6	5.6	5.4
5.1 – 10	4.5	5.6	5.6	5.6	4.5
10.1 – 20	5.6	6.8	6.8	6.8	5.6
20.1 – 30	6.8	8.1	8.1	8.1	6.8
30.1+	9	9.9	10.8	9	9

Source: Jerusalem Water Authority, 2012

'Ein 'Arik has approximately 60 rainwater harvesting cisterns, in addition to two water springs ('Ein 'Arik Village Council, 2011) (See Table 12 for more information on the springs).

Table 12: Water Springs in 'Ein 'Arik

Name of Spring	Type of Use	Average Pumping Rate (m³/ year)
'Ein 'Arik al Fauqa Spring	Agriculture & Domestic	180,491
'Ein 'Arik at Tahta Spring	Agriculture	67,382
Source: PWA, 2010		

#### **Sanitation:**

'Ein 'Arik lacks a public sewerage network with most of the village residents using cesspits for the disposal of wastewater ('Ein 'Arik Village Council, 2011).

Based on the estimated daily per capita water consumption, the estimated amount of wastewater generated per day is approximately 66 cubic meters or 24,146 cubic meters annually. At the individual level in the village, it is estimated that the per capita wastewater generation is approximately 39 liters per day. The wastewater collected by cesspits is discharged by wastewater tankers directly to open areas or nearby valleys without concern for the environment. There is no wastewater treatment either at the source or at the disposal sites and this poses a serious threat to the environment and to public health (ARIJ - WERU, 2012).

#### **Solid Waste Management:**

The Joint Services Council/ Group VII for Solid Waste is responsible for managing the collection and disposal of solid waste generated by citizens and establishments in the village. As the process of solid waste management is costly, a monthly fee of 15 NIS is charged to the population served by domestic solid waste collection and transportation services. However, only 60% of these fees are collected from the citizens ('Ein 'Arik Village Council, 2011).

Most of the population in 'Ein 'Arik benefit from the solid waste services, whereby waste is collected from households, institutions, shops, and public squares in plastic bags and then transferred to 40 containers spread throughout the locality. The Joint Council collects the solid waste from the containers

once a week and transports it using a waste vehicle to a dumping site shared with neighboring localities, 5km from the village, where it is burnt and buried ('Ein 'Arik Village Council, 2011).

The daily per capita rate of solid waste production in 'Ein 'Arik is 0.7kg. Thus the estimated amount of solid waste produced per day from the 'Ein 'Arik residents is nearly 1 ton, or 376 tons per year (ARIJ - WERU, 2012).

### **Environmental Conditions**

Like other villages and towns in the governorate, 'Ein 'Arik experiences several environmental problems which must be addressed and solved. These problems can be identified as follows:

#### **Water Crisis**

- Water is cut off by the Jerusalem Water Authority for long periods of time during summer in several neighborhoods of the village for several reasons:
  - (1) Israeli control over Palestinian water resources causes problems in the organization of water pumping and its distribution among populations. The Jerusalem Water Authority distributes water to various areas on an interval basis because the amount of water available is not sufficient to supply everyone's needs simultaneously.
  - (2) High rate of water losses, because the water network is old and in need of rehabilitation and renovation.
- Lack of a public water reservoir in the village to be used by residents during water shortages.

#### **Wastewater Management**

• The absence of a public sewage network means that in 'Ein 'Arik residents are forced to use unhygienic cesspits for the disposal of wastewater, and/or to discharge wastewater in the streets. This is particularly common in winter, as citizens cannot afford the high cost of sewage tankers during this period. These methods facilitate environmental damage, health problems, and the spread of epidemics and diseases in the village. This wastewater also contaminates the groundwater and water collected in household cisterns (rainwater harvesting cisterns) because most cesspits are built without lining, allowing wastewater to enter into the ground and avoiding the need to use sewage tankers. Moreover, the untreated wastewater collected from cesspits by sewage tankers is disposed of in open areas without concern for the damage it causes to the environment and to residents' health.

#### **Solid Waste Management:**

• The lack of a central sanitary landfill to serve in 'Ein 'Arik and the other neighboring communities in the governorate is due mainly to the obstacles created by the Israeli authorities for local and national institutions in granting licenses to establish such a landfill, because the appropriate land is within Area C and under Israeli control. Additionally, the implementation of

such projects depends on funding from donor countries. The lack of a sanitary landfill is a source of pollution to the groundwater and soil through the leachate produced from the solid waste, and produces bad odors and distortion of the landscape.

## **Impact of the Israeli Occupation**

### Geopolitical status in 'Ein 'Arik

According to the Oslo II Interim Agreement signed in 28<sup>th</sup> September 1995 between the Palestinian Liberation Organization (PLO) and Israel, 'Ein 'Arik was divided into areas "B" and "C". Approximately 435 dunams (7.3% of the village's total area) were assigned as area B, where the Palestinian National Authority (PNA) has a complete control over civil matters but Israel continues to have overriding responsibility for security. Area B constitutes most of the inhabited Palestinian areas, including municipalities, villages and some camps. The rest of the village's area, constituting 5,514 dunams (92.7% of the total area), is classified as area C, where Israel retains full control over security and administration related to the territory. In area C Palestinian building and land management is prohibited unless through consent or authorization by the Israeli Civil Administration. Most of the lands lying within the area C are agricultural areas and open spaces (table 13).

Table 13: The Geopolitical Divisions of 'Ein 'Arik - Ramallah Governorate

Area	Area in dunams	Percent of Total village		
Aica		area		
Area A	0	0		
Area B	435	7.3		
Area C	5,514	92.7		
Nature Reserve	0	0		
Total	5,949	100		

Source: Source: ARIJ-GIS, 2012

## 'Ein 'Arik village and the Israeli Occupation Practices

The Israeli Occupation authorities confiscated thousands of dunams of land for the construction of the Segregation Wall south of the village and on Beituniya lands. This led to the isolation of 'Ein 'Arik and the neighboring villages from the northwest communities of Jerusalem Governorate and from the agricultural lands in Beituniya and its neighboring villages that were isolated behind the Wall.

Following the outbreak of the second Palestinian Intifada in September 2000, the Israeli occupation authorities established hundreds of Israeli military checkpoints throughout the West Bank. These include a permanent military checkpoint that hinders the communication of villages west of Ramallah, including

'Ein 'Arik, and prevents them from using the main linking bypass road no. 443. This road is exclusively for the use of the Israeli settlers.

'Ein 'Arik, like many Palestinian villages, was subject to the Israeli incursions aimed at spreading panic and terror among Palestinian citizens. These incursions included attacks, arrests of Palestinians, invading homes, and searching and tampering with their contents.

### Issued Military Orders in 'Ein 'Arik Village

The Israeli Occupation Army has issued many military orders to confiscate lands in 'Ein 'Arik for the construction of the Segregation Wall, including the following:

- Israeli Military Order No. (21/96/T): Issued on the 31<sup>st</sup> of January 1996. It confiscates lands from 'Ein 'Arik and Beituniya localities for the purpose of establishing a 3.2km road between the two localities to connect with Ofar Israeli Military Base.
- Israeli Military Order No. (03/98/T): Issued on the 4<sup>th</sup> of November 1998. It confiscates lands from 'Ein 'Arik, Deir 'Ibzi', Beituniya and 'Ein Qiniya localities for the construction of a road 4470m long and 80m wide.

16

### **Development Plans and Projects**

### **Implemented Projects**

'Ein 'Arik village council has implemented several development projects in 'Ein 'Arik during the past five years (See Table 14).

Table 14: Implemented Development Plans and Projects in 'Ein 'Arik During the Last Five Years

Name of the Project	Туре	Year	Donor
Pavement of internal roads	Infrastructure	2010	Ministry of Finance
Construction of 'Ein 'Arik Co-educated Secondary School	Educational	2010	Arab Banks Fund
Source: 'Ein 'Arik Village Council, 2011			

# **Proposed Projects**

'Ein 'Arik Village Council, in cooperation with the civil society organizations in the village and the village residents, hopes to implement several projects in the coming years. The project ideas were developed during the PRA workshop conducted by ARIJ staff in the village. The projects are as follows, in order of priority from the perspectives of workshop participants:

- 1. Constructing a services complex.
- 2. Establishing a sewerage network (5 km).
- 3. Establishing a health clinic with the necessary equipment and facilities.
- 4. Constructing agricultural roads (10 km).
- 5. Reclaiming agricultural lands.
- 6. Rehabilitating the public road.
- 7. Expanding the electricity and water networks (2 km).
- 8. Constructing retaining walls (6 km).
- 9. Establishing a public park.
- 10. Restoring archaeological sites in the village.

# **Locality Development Priorities and Needs**

'Ein 'Arik suffers from a significant shortage of infrastructure and services. Table 15 shows the development priorities and needs in the village according to the village council's point of view.

Table 15: Development Priorities and Needs in 'Ein 'Arik

No.	Sector	Strongly	Needed	Not a	Notes	
	Infracturation	Needed rol Noods		Priority		
Infrastructural Needs						
1	Opening and Pavement of Roads	*			12km <b>×</b>	
2	Rehabilitation of Old Water Networks			*		
3	$\mathcal{E}$				2km	
	Areas			*		
4	Construction of New Water Networks			*	2	
5	5 Rehabilitation/ Construction of New Wells or Springs				2 springs	
6	Construction of Water Reservoirs			*		
7	Construction of a Sewage Disposal Network			*		
8	Construction of a New Electricity Network			*		
9	9 Providing Containers for Solid Waste Collection				20 containers	
10	Providing Vehicles for Collecting Solid Waste	*			1	
11	Providing a Sanitary Landfill	*				
	Health Needs					
1	Building of New Clinics or Health Care Centres	*			a health center	
2	Rehabilitation of Old Clinics or Health Care Centres			*		
3	Purchasing of Medical Equipment and Tools			*		
	Educationa	al Needs				
1	Building of New Schools			*		
2	Rehabilitation of Old Schools			*		
3	Purchasing of New Equipment for Schools			*		
	Agricultur	e Needs				
1	Debekilitetian of Assigniture Londo			*		
1	Rehabilitation of Agricultural Lands	*		•	50 cisterns	
3	č			*	50 cisteriis	
4				*		
5				*		
6					20 greenhouses	
7	Rehabilitation of Greenhouses			*	20 greeniouses	
8	Field Crops Seeds	*				
9	Plants and Agricultural Supplies	*				
	1 min min 1 gironturur buppiros					

**★**5km are sub roads and 7km are agricultural roads

Source: 'Ein 'Arik Village Council, 2011

### **References:**

- Applied Research Institute Jerusalem (ARIJ), 2012. Geographic Information Systems and Remote Sensing Unit; Land Use Analysis (2010) – Half Meter High Accuracy. Bethlehem -Palestine.
- Applied Research Institute Jerusalem (ARIJ), 2012. Geographic Information Systems and Remote Sensing unit Database. Bethlehem Palestine.
- Applied Research Institute Jerusalem (ARIJ). 2012. Water & Environment Research Unit Database (WERU). Bethlehem Palestine.
- 'Ein 'Arik Village Council, 2011.
- Jerusalem Water Authority (for Ramallah & Al Bireh areas) (2011). Detection showing the amount of water sold from 1/1/2010 till 31/12/2010. Ramallah Palestine.
- Jerusalem Water Authority (2012). Jerusalem Water Authority's Website; Data Retrieved on the first of March. <a href="http://www.jwu.org/newweb/atemplate.php?id=87">http://www.jwu.org/newweb/atemplate.php?id=87</a>.
- Ministry of Education & Higher Education (MOHE) Ramallah, 2011. Directorate of Education; A database of schools (2010/2011). Ramallah Palestine.
- Palestinian Ministry of Agriculture (MOA), 2009. Directorate of Agriculture data (2008/2009). Ramallah Palestine.
- Palestinian Central Bureau of Statistics. 2009. Ramallah, Palestine: General Census of Population and Housing Censuses, 2007.
- Palestinian Water Authority. 2010. Ramallah, Palestine: Quantities of Water Supply & Consumption in the West Bank Governorates, 2009.